# Marine Renewable Energy Space-Use Conflicts?

Carrie Pomeroy, PhD

California Sea Grant & UC Santa Cruz
CMANC Fall Meeting
Monterey, CA
November 7, 2013



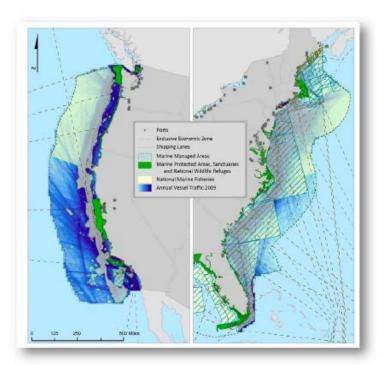
# Road Map

- Study overview
- Selected results
- Considerations for MRE
  - and for coastal and marine spatial planning?

# Study Overview

OCS Study BOEM 2012-083

#### Identification of Outer Continental Shelf Renewable Energy Space-Use Conflicts and Analysis of Potential Mitigation Measures



U.S. Department of the Interior Bureau of Ocean Energy Management

#### **Project Objectives**

- potential space-use conflicts related to OCS MRE activities on the US East and West Coasts
- Describe strategies for avoiding or mitigating conflicts, and mechanisms for improving communication and cooperation among 'stakeholders'

# **Project Elements**

- 1. Literature review and annotated bibliography
- 2. Development of a geospatial database
- 3. Context-gathering via stakeholder engagement
- 4. Report with recommendations



# **Project Focus**

#### User groups engaged

- Non-commercial
  - Recreational fishing, recreational boating, and research
- Commercial fishing
  - Fishermen, processors, mariculturists
- Commercial non-fishing
  - Shippers, towboat operators, public safety operations

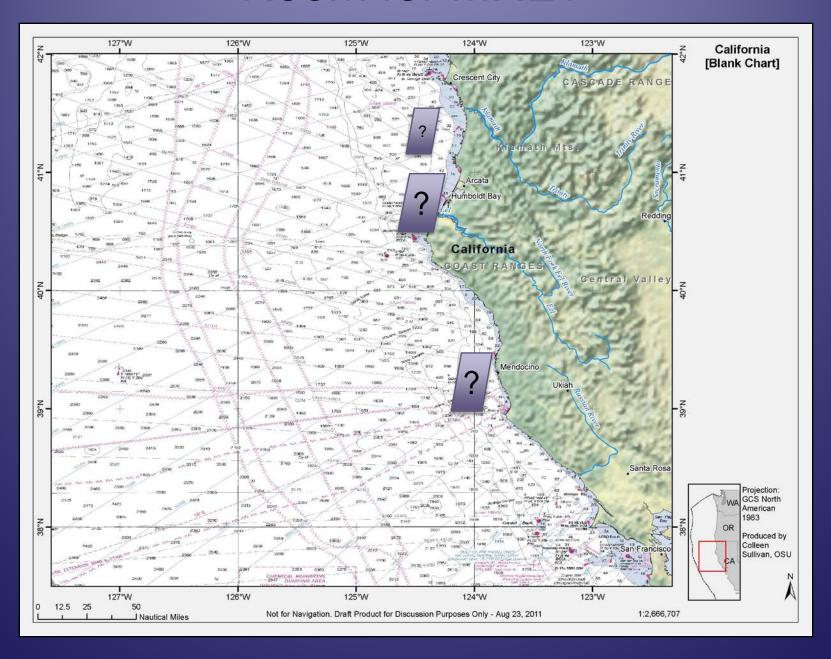
#### Topics explored

- Space-use characteristics
- Compatible and conflicting use
- Economic/social/cultural impacts
- Perspectives on and strategies for mitigation
- Preferences for communication, information-gathering and user engagement

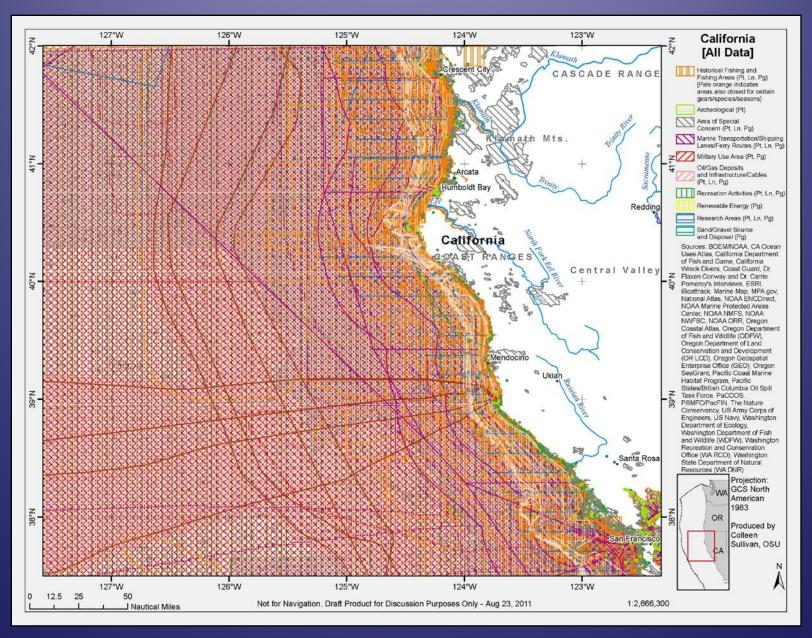
### In other words...

- Characteristics of marine and coastal space that current users value
- How these characteristics would affect and be affected by MRE
- How current users negotiate ocean space use
- Ideas about appropriate mitigation for MRE conflict
- Preferences for communication and engagement for MRE - and broader ocean - management

## Room for MRE?



# It's a Busy Ocean!



## Space-Use Characteristics and Values

- Ocean space use is multifaceted, complex, dynamic – at sea and on shore
- Diverse environmental, socioeconomic and regulatory factors affect use
- Diverse non-economic values (also) matter
  - Flexibility
  - Access to diverse places
  - Social and economic interdependence
  - Livelihood, well-being and social identity
  - Local knowledge and perspective

## Space-Use Conflict and Coordination

- With multiple uses, there are compatibilities, incompatibilities, and conflicts
  - Formal and informal strategies for avoiding or resolving conflict
  - Diverse values can nonetheless be hard to reconcile
  - "It's a dance"



## Potential Space-Use Conflict Related to MRE

#### Different needs, different perspectives

#### **Fishing**

- Dynamic
- Nuanced
- Short-term claims on space
- Access is key
  - Common property/ common pool
  - Flexibility

#### MRE

- Static
- Straightforward
- Long-term claims on space
- Exclusionary



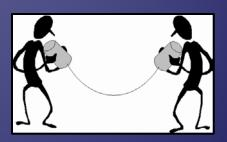
# Mitigation

- "Pay to get out of the way" often is impractical and/or undesired
- Avoidance of conflict is highly valued
- Different opinions and ideas
  - Pay most affected individuals directly
  - Don't pay them directly; create community funds
  - Invest in projects that support existing uses
  - Ease other restrictions on use (e.g., MPAs)



# Communication and process

- Most people want to be engaged early and often
  - to protect their values and interests
  - to share knowledge
- Message from the community
  - Involve us from the get-go
  - Use our knowledge; work with us
  - Don't waste our time if you're not going to use the information (you collect and we provide)
  - Don't lie to us



#### **Process**

- Diverse processes
  - may require different kinds of information, but
  - have cumulative effects on people and communities
- Cumulative knowledge & experience
  - community members
  - researchers
  - managers
- Two analogies
  - moving into a neighborhood
  - a choreographed dance



# **BOEM Project Recommendations**

- Establish a system of early and meaningful communications among affected parties
- Recognize the limitations of maps as conflict management tools
- Promote the development and dissemination of accurate information
- Recognize, respect and work with
  - cultural, social and geographic differences
  - local values and institutions
  - diverse types of knowledge





#### Thank you!

#### cpomeroy@ucsd.edu 831-459-4173

#### Acknowledgements

- Project cooperators: Flaxen Conway, Madeleine Hall-Arber, Michael Harte, Daniel Hudgens, Thomas Murray, Colleen Sullivan, John Weiss, Jack Wiggin, Dawn Wright
- Research participants and others who supported this work
- Funding: US Bureau of Ocean Energy Management (BOEM),
   Contract M09PC00037













#### **Process**

- Who decides
  - Feds
  - States
- How
  - Command and control
  - Bottom up
- On what basis
  - Narrow economic valuation of existing uses
  - Scope of expected benefit
    - Local ----- national
- How conflict is avoided or mitigated
  - Boundaries, buffers and compensation

